An increasingly "data driven society" is forcing the migration into an almost immaterial world, prompting Information and Communication Technology together with the Smart City.

The crisis of the traditional real estate industry, propelled by the global finance system, is contributing to re-evaluate the theme of Public Space as a "space of encounter, sharing, experience and inclusivity", mapping the everyday life to discover unexpected Urbanities, through the application of innovative strategies and tools.

As an immediate consequence, new "forms" of cities are strongly brought to our attention: the "city of sharing", the "city of temporariness", the "city of Life between buildings", giving an unexpected impulse to incremental Urbanism of evolving cities.

In such a way, the very idea of the city is radically under discussion. We are then required to answer these numerous questions in order to define the scientific coordinates for the City of the 21st century.

Morphology and Urban Design - new strategies for a changing society. 6th ISUFitaly International Conference | Bologna, 8-10 June 2022. Book of Papers.

ISBN: 978-88-941188-9-6



MORPHOLOGY AND URBAN DESIGN 6th ISUFitaly International Conference | Bologna, 8-10 June 2022

Book of Proceedings



6th ISUFitaly International Conference | Bologna, 8-10 June 2022

MORPHOLOGY AND URBAN DESIGN new strategies for a changing society

Marco Maretto, Nicola Marzot, Annarita Ferrante









U+D urbanform and design online journal http://www.urbanform.it/



Researches in Architecture and Urban Morphology https://www.r-a-m.it/



Ordine degli ingegneri della provincia di Bologna https://www.ordingbo.it/



Ordine degli architetti di Bologna https://www.archibo.it//

ISUFitaly

International Seminar on Urban Form Italian Network http://www.isufitaly.com/

Contacts

Phone: +0668878832 Fax: +0668878832

Graphic design and layout by Francesco Scattino



PROCEEDINGS

edited by Marco Maretto, Nicola Marzot, Annarita Ferrante

with the collaboration of Silvia Tagliazucchi, Francesco Scattino, Greta Pitanti

Contents

Organization	9.
Presentation	13.
Foreword	17.
Plenary Sessions	22.
Conference Themes	59.
Index	60.

Organization

Curators

Marco Maretto - University of Parma, Italy Nicola Marzot - University of Ferrara, Italy Annarita Ferrante - University of Bologna, Italy

Keynotes

Orazio Carpenzano - 'Sapienza' University of Rome, Italy
Helena Coch - Polytechnic University of Catalonia, Spain
Alberto Ferlenga - IUAV University of Venice, Italy
Luigi Franciosini - 'Roma 3' University, Italy
Kayvan Karimi - The Bartlett School of Architecture, United Kingdom
Raffaele Laudani - University of Bologna, Italy
Gino Malacarne - University of Bologna, Italy
Alessandro Melis - New York Institute of Technologies, USA
Bruno Messina - University of Catania, Italy
Vitor Oliveira - ISUF International President, Portugal
Franco Purini - 'Sapienza' University of Rome, Italy
Carlo Quintelli - University of Parma, Italy

Scientific Committee

Alessandro Camiz - Özyeğin University, Turkey Renato Capozzi - 'Federico II' University of Naples, Italy Alessandra Capuano - 'Sapienza' University of Rome, Italy Paolo Carlotti - 'Sapienza' University of Rome, Italy Orazio Carpenzano - 'Sapienza' University of Rome, Italy Giancarlo Cataldi - University of Florence, Italy Nadia Charalambous - University of Cyprus, Cyprus Domenico Chizzoniti - Polytechnic University of Milan, Italy Vincente Colomer Sendra - Polytechnic University of Valencia, Spain Armando dal Fabbro - IUAV University of Venice, Italy Carlos Dias Coelho - University of Lisbon, Portugal Wowo Ding - University of Nanjing, China Alberto Ferlenga - IUAV University of Venice, Italy Annarita Ferrante - University of Bologna, Italy Loredana Ficarelli - Polytechnic University of Bari, Italy Luigi Franciosini - 'Roma 3' University, Italy Pierre Gauthier - Concordia University Montreal, Canada Jörg H. Gleiter - Technische Universität Berlin, Deutschland Matteo leva - Polytechnic University of Bari, Italy Hidenobu Jinnai - Hosei University, Japan Anna Agata Kantarek - Kraców University of Technology, Poland Kayvan Karimi - The Bartlett School of Architecture, United Kingdom Aise Sema Kubat - Istanbul Technical University, Turkey Gino Malacarne - University of Bologna, Italy Teresa Marat-Mendes - University of Oporto, Portugal Marco Maretto - University of Parma, Italy Sara Marini - IUAV University of Venice, Italy Nicola Marzot - University of Ferrara, Italy Alessandro Merlo - University of Florence, Italy Carlo Moccia - Polytechnic University of Bari, Italy Gianpiero Moretti - University of Laval, Canada Dina Nencini - 'Sapienza' University of Rome, Italy Vitor Oliveira - ISUF International President, Portugal Stael Alveira Pereira Costa - Federal University of Minas Gerais, Brazil

Attilio Petruccioli - 'Sapienza' University of Rome, Italy Sergio Porta - University of Strathclyde Glasgow, Scotland Franco Purini - 'Sapienza' University of Rome, Italy Carlo Quintelli - University of Parma, Italy Ivor Samuels - University of Birmingham, United Kingdom Brenda Scheer - University of Utah, USA Giuseppe Strappa - 'Sapienza' University of Rome, Italy Fabrizio Toppetti - 'Sapienza' University of Rome, Italy Annalisa Trentin - University of Bologna, Italy Marco Trisciuoglio - Polytechnic University of Turin, Italy Tolga Ünlü - Çukurova University, Turkey Giorgio Verdiani - University of Florence, Italy Anne Vernez Moudon - University of Washington, USA Federica Visconti - 'Federico II' University of Naples, Italy Michele Zampilli - 'Roma 3' University, Italy

Organizing Committee

Marco Maretto - University of Parma
Nicola Marzot - University of Ferrara
Annarita Ferrante - University of Bologna
Paolo Carlotti - 'Sapienza' University of Rome
Silvia Tagliazucchi - University of Ferrara
Chiara Finizza - University of Parma
Antonio Licchetta - University of Parma
Alice Monacelli - 'Sapienza' University of Rome
Greta Pitanti - 'Sapienza' University of Rome
Francesco Scattino - 'Sapienza' University of Rome

Sixth ISUFItaly Conference Presentation

We open today the sixth conference organized by the Isufitaly Association, the Italian network of the International Seminar on Urban Form that we founded 38 years ago with the contribution of the English school of geographers which followed the scientific tradition of the researches of M.R.G Conzen (which had, in turn, roots in the tradition of German cultural geography) and the school of Italian architects referred to the studies of Gianfranco Caniggia and Saverio Muratori, with its roots in the studies on urban form conducted between the wars by innovators such as Gustavo Giovannoni, Arnaldo Foschini, Giovan Battista Milani.

From the beginning it seemed clear to all of us how useful the disciplinary differences and how fertile integration between the two groups were.

Geography is a fundamentally descriptive discipline. However, it was interpreted by the Conzenian school with great attention to the shape of the city, and after all the Muratorian school considered reading, in turn, intended as a critical study of the built reality, an integral part of the architectural design itself. Indeed it considered the very form of the territory as architecture. This explains why our Association, made up mainly of architects, had the project as the central object of our studies.

Isufitaly was founded much later, in March 2007, with the aim of promoting above all those studies in urban morphology having the architectural design as their goal.

In these sixteen years, during which I had the honour of being its president, the Association has grown a lot, gaining a significant role in the context of urban morphology scholars.

I think a good job has been done, despite few inevitable mistakes. Above all we remained consistently in our cultural area of interests, within the sphere of what can be rationally verifiable and didactically transmittable. This in a cultural context in which the disciplinary boundaries of the architectural design seemed increasingly uncertain. Today each of us knows well that beyond those boundaries other important questions arise, of different nature, linked to languages and meanings, to new investigation techniques, to perception and to the artistic component of our work. But we also knows that it is crucial to preserve and develop in contemporary terms a nucleus of knowledge and methods which allows any aesthetic synthesis to be based on sharable foundations, as required by the civil responsibility of our work.

In this spirit, since its foundation, the Association has organized conferences and communicated its activities. As president, I have also considered vital the parallel activities in which the members of Isufitaly participate, such as the organization of meetings, university courses and publications.

It seems to me that, over time, even in these specific activities, our Association has earned the esteem of similar organizations which, in the wake of Isufitaly, have been founded all over the world.

It would take too long just to list the activities carried out by all of us in these years.

I will only mention the two most recent, linked to each other, which, I believe, have had particular success and international echo. The first arises from the idea of transforming Isufitaly, from a structure that only plays an aggregative role and disseminates the themes of urban morphology, into an active subject, which carries out research and manages its organization. The occasion was the Kaebup project, Alliance for Evidence-Based Urban (Knowledge coordinated by Nadia Karalambous of the University of Cyprus with the aim of studying the relationship between urban morphology and design. Unlike the other participating academic partners, who reorganized the research within the university structures, I chose to involve Isufitaly which was supposed to represent, symmetrically to other departments, the Italian referent in research management. It should have been a first experiment: other members could have brought other projects and funding, contributing, while their autonomy would be respected, to strengthening the scientific credibility of the Association.

As part of the research, some of us organized the ISSUM, International Summer School in Urban Morphology, which we will discuss in a future session in this conference. I think it could be a useful experiment not only for Isufitaly but also for all the Isuf regional networks and could have interesting developments.

As president of Isufitaly let me therefore say that the outgoing Isufitaly Board has not only taken care of the administrative aspect of the Association, but of an organic structural project that includes communication (conventions, conferences, website) research (participation in financed projects) and, finally, teaching (with the Summer School).

Let me also make a brief consideration on the future of Isufitaly.

As it should be, within Isufitaly the interests of each of us, our beliefs, even our own values, have differentiated, and are increasingly differentiating, over time. The reasons are several (scientific, professional, academic) and all valid, but we must not hide the fact that, for this reason, we are going through a phase of crisis completely new in the story of our common work.

Change, however, is the salt of any structure aimed at experimentation. If it is likely that this condition leads to difficulties in organizing common work, also implying a risk of losing our identity, it is also true that the differences that have arisen could constitute, if well used, not a reason for division, but a resource. And since I consider that my duty, under the new conditions, has been exhausted, I believe that whoever will takes my place, will have to place this consideration at the centre of future projects.

A mention to the specificity of this conference.

This sixth Isufitaly meeting has a particular character for several reasons, all linked to the fact that it takes place in Bologna. For the

first time it is not organized within an architecture faculty but an engineering one, opening up, in my opinion, a new field of interests for Isufitaly. I recall that the Bologna Faculty of Engineering boasts an illustrious tradition in the field of urban studies, and that a well-known representative of it, Adolfo Dell'Acqua, participated in our first conferences proposing important reflections on the integration between morphology and design. This tradition continues today, in contemporary terms, with the work of Annarita Ferrante (co-chair of this conference) on the existing building heritage.

Bologna was also the seat of some of the most interesting urban experiments in Italy.

I recall, among others, the innovative ideas of Pier Luigi Cervellati on the function of the historic centre organically understood in the context of the entire urban and territorial organism.

Furthermore, Bologna has a particular interest for us as well for the tradition of studies and experiments on the relationship between governance and the city development process. Not surprisingly, the city has had, over time, administrations that have sometimes been an example of a virtuous management in the transformations of the building fabric.

For this reason, some of the central themes of the conference are precisely the problems of urban policy, governance, urban communities and public space as a laboratory for transformation. Another relevant theme is that of the renewal of the analysis and

design tools of the urban space, the study of new technologies dedicated to new environmental strategies.

Of course, ample space will be given to traditional themes of our conferences such as the reading and design of the existing city integrated with the ever-current theme of urban regeneration, I believe that the organizers of the conference and their collaborators have done a generous and intelligent job. I thank them all on behalf the Board of the Association and I wish everyone a good job for the next few days.

Giuseppe Strappa
President of ISUFITALY

Foreword

Since the beginning of the third millennium, the rapid changes that contemporary societies are facing are radically transforming the perception and the structures of our cities. New topics seem to dictate the political agenda, suggesting alternative options to manage the emerging urban mutations.

An increasingly "data-driven society" is forcing the migration into an almost immaterial world, prompting Information and Communication Technology together with the Smart City.

The crisis of the traditional real estate industry, propelled by the global finance system, is contributing to a renewed consideration of the Public Space as a "space of encounter, sharing, experience and inclusivity", mapping the everyday life to discover unexpected urbanities, through the application of GPS to record pedestrian movement flows.

Most of the deficiencies in the governance methods are addressing us with new social, economic, cultural roles, inviting human beings to perform as strategic Agents of Change. As an immediate consequence, new "forms" of cities are strongly brought to our attention: the "city of sharing", the "city of temporariness", the "city of Life between buildings", giving an unexpected impulse to the so-called incremental Urbanism processes.

In such a way, the very idea of the city is radically under discussion. We are then required to answer these numerous questions in order to define the scientific coordinates for the city of the 21st century. In that respect, the conference has been calling experts in the field of Urban Studies in order to reflect upon the following main topic:

1. Communities and Governance

The role of Communities and Neighborhoods, conceptually framed within urban policies based on new participatory concepts, sustainable oriented principles and supported by the idea of "proximity" and multi-layer strategies of land management, are one of the test beds of new approaches in Urban Morphology. Research approaches, as well as design strategies, must be able to read these phenomena, to understand them and translate them into tools for supporting decision makers, stakeholders, citizens, in the transformation process of the city.

2. New methods and Technologies for the urban analysis
The society of the 21st century, being "data-driven", will be highly
technological. Urban Morphology should be able to deal with these
issues and learn to play an active role in their development, so as to
consist in a mediation tool between environmental strategies and
the city. It should also experiment with new technological means
by developing new analytical methodologies capable of grasping
the ongoing transformations.

3. Reading the changing Urban Form

A Classic in Urban Morphology, urban analyzes and the theories underlying them constitute its very foundations, the greatest legacy, of the International Seminar on Urban Form. A legacy that must be fed and implemented in new research and new studies, demonstrating the capacity to deal with the new emerging challenges of evolving cities. If unsuccessful, in that respect, the meaning of the urban morphological discipline will be lost.

4. Designing the sustainable Urban Form

Urban Morphology is also the basis for Urban Design. The city of the 21st century has to be sustainable, to react the ever-changing conditions of existence. The complexity of urban phenomena requires, therefore, a scientific awareness capable of catalyzing different disciplines and expertise, different needs, different themes, within the urban fabrics. Fabrics that will, in turn, be an expression of this complexity, giving "form" to it.

Under those circumstances, Urban Morphology can claim again a disciplinary status.

It is not simply a matter of broadening the disciplinary horizon of Urban Morphology. It is a question of defining a new theoretical and methodological framework, a new "horizon of meaning", and new analytical tools, to understand the complexity of the city's transformation processes. In other words, it is a matter of building a renewed morphological discipline able of intercepting the needs of the globalized society and translate them into physical forms.

Marco Maretto, Nicola Marzot and Annarita Ferrante Conference Chairs

Conference Themes

- **C** | Communities and Governance
- **N** | New Methods & Technologies for the Urban Analysis
- R | Reading the Changing Urban Form
- **D** | Design a Sustainable Urban Form
- **UD** | Reading U+D Prize

Communities and Governance

68	Type, rule and exception. Michela Barosio, Martina Crapolicchio
80	Città Giardino Aniene. A persistent experience of quality in urban design. Michele Bianchi, Elena Ogliani
92	Ethics, Resilience and Legacy. Some observations on the concept of territory defined by Saverio Muratori. Pina Giusi Ciotoli
102	The definition of borders as a possibility to shape the open space of the city. Ermelinda di Chiara
112	Mapping a genealogy of the in-between the buildings starting from postwar CIAM reflections. Elena Giaccone
124	In)forms of empowerment. The role of the project in inclusive urban transformation processes. Santiago Gomes
136	The concept of "Venustas" in the current design practices. Andrea Guidotti
146	Self-organized peripheries in Mediterranean cities. Examples from Rome and Jerusalem. Munir Khader, Giovanni Fusco
160	Notes for a morphological critique of the notion of territory: The 'archipelago' as a paradigm of the contemporary urban condition. Nicola Marzot
174	São Paulo - the changing city. Solange Moura Lima de Aragão
180	Urban morphology in urbanism: towards a more holistic paradigm. <i>Lucia Nucci</i>
186	Bologna and the Porticoes, the form of a shared space. Valentina Orioli
192	Tourism as impulse of urban and social transformation - Local frames of a global phenomenon. Christina Papadopoulou
198	The School as the City: Rewriting and Collaging an Urban Morphology. Vimercate Schools Campus' Design. Laura Anna Pezzetti, Helen Khanamirvan

212	A strategic-multidisciplinary approach to reduce the seismic risk. Ongoing activities within the Adriseismic project. Giorgia Predari, Lorenzo Stefanini, Angela Santangelo, Giulia Marzani
224	CONF.I.A.N.Ç.A. a moment of stillness, self-reflection and connection in the ever-moving reality of modern societies. Vicky Simitopoulou
234	Smart Façades for resilient cities. Ilaria Spasari
242	From urban morphology to collective intelligence: co-designing public walks for a new neighborhood narrative. Silvia Tagliazucchi
254	Architects' roles in community regeneration with 'Residents Deep Participation'. Han Wang, Li Bao
	New Methods & Technologies for the Urban Analysis
264	Exploring how Amman's Abdali redevelopment project is considered state-led gentrification through text mining techniques. Ruba Alomary, Javis Ebua Otia
264	state-led gentrification through text mining techniques.
	state-led gentrification through text mining techniques. Ruba Alomary, Javis Ebua Otia The new form of the old city. The case of les Halles, urban reasons and project's choices.
278	state-led gentrification through text mining techniques. Ruba Alomary, Javis Ebua Otia The new form of the old city. The case of les Halles, urban reasons and project's choices. Claudia Angarano GIS-based procedure for urban fabrics characterisation. The case study of Bologna.
278 290	state-led gentrification through text mining techniques. Ruba Alomary, Javis Ebua Otia The new form of the old city. The case of les Halles, urban reasons and project's choices. Claudia Angarano GIS-based procedure for urban fabrics characterisation. The case study of Bologna. Anna Chiara Benedetti, Carlo Costantino, Riccardo Gulli Overwrite the real.
278290304	state-led gentrification through text mining techniques. Ruba Alomary, Javis Ebua Otia The new form of the old city. The case of les Halles, urban reasons and project's choices. Claudia Angarano GIS-based procedure for urban fabrics characterisation. The case study of Bologna. Anna Chiara Benedetti, Carlo Costantino, Riccardo Gulli Overwrite the real. Alessandro Gaiani METYS: MEtropolitan CarTographY for Sustainability. Modeling Metropolitan Landscapes through maps for Urban-Rural Morphotypes Projects.

Rossella Gugliotta

344	Typological process of the historical courtyard houses in Yazd, Iran. Nahal Khorrami, Alessandro Camiz, Alessandra de Cesaris
360	Morphogenetics of small size towns. The analysis of urban fringes in internal Ligurian centers. Giampiero Lombardini
372	Parametric analysis of urban form, from geometrical to topological. Luca Maricchiolo
386	Parametric Architecture and Operational Research: an attempt to apply Luigi Moretti's theory on today's urban design analysis. Martina Meulli
392	Learning from Monasteries. New Collective Spaces for Naples Ancient City Salvatore Pesarino, Ferruccio Izzo, Luigiemanuele Amabile, Lorenzo Giordano
402	New methods and Technologies in Urban Analysis: How Dynamic Morphology influences the transformation of Public Space. Greta Pitanti, Marco Maretto
412	A Systematic Approach to Urban Block: Defining Automatic Tool for Urban Form. Didem Turk
422	The role of the urban project in the transition from city to smart city. Case studies in Umbria. Paolo Verducci, Valerio Palini
430	Exploring the evolution process of the urban form model of Xiaoxihu Block in Nanjing from the perspective of topological networks. <i>Xiao Xiao, Zidong Liu</i>

Reading the Changing Urban Form

- Street space as contact space; a comparative analysis of street regeneration projects between Rome and Barcelona.

 Francesca Ambrosio, Sophia Arbara

 Mapping Time. Structures for the Imagination.

 Lamberto Amistadi
- Reading the changing Urban Form of Siberian Cities.

 Daria Aleksandrovna Belova

476	The formation process the Regio quartadecima Constantinopolitana. Relocating Constantine's walls. Alessandro Camiz
486	Novi sed antiqui methods and techniques for urban analysis and project. Knowledge and design for the Vkhutemas museum in Moscow. Renato Capozzi, Federica Visconti
496	The typology of the "Sandal Bedestan" in the Grand Bazaar, Istanbul. Irem Ezgi Çiftçi, Alessandro Camiz
508	The dissent city's urban form. Maria Fierro
520	Programmatic and paradigmatic components. Iconology in the relationship between Architecture and Urban Morphology. Tommaso Lolli
530	Reading the ancient city: projects for the archaeological area of Tyndaris. The form of the nature, the form of the city, the value of the monument. Oreste Lubrano
542	A lesson about the form. Dissonances and complementarities in Luisa Anversa Ferretti's and Giuseppe Samonà's projects for the extension of the University of Cagliari. Andrea Manca, Giovanni Battista Cocco
550	Alternative models for city-density: the city built on itself. Elisa Maruelli
558	The built form and urban morphology in the historic city of Korça, Albania. Ledita Mezini, Jona Muçollari
570	Historical urban renewal as a preface to current city changes. The case of Ciutat Vella, Valencia. César Damián Mifsut García
578	Reading the urban form through the green-grey armature as a tool for spatial regeneration: the case of Piacenza. Federico Mistò, Carles Crosas Armengol, Antonella Contin, Julián Galindo González
590	The concept of porosity in the Japanese reality. Alice Monacelli, Marco Maretto
600	Mapping the evolution of urban form in Tirana Jonila Prifti
610	In-formal settlements: recurrent patterns and permutations. Mapping the changing morphology of informal settlements.

Ana Ricchiardi

624	Diachronic urban morphology: The formation process of Ait Ben Haddou, Morocco. Imane Saidi, Alessandro Camiz
636	Character and applications of Historical Judgement in architectural and urban design. Francesco Scattino, Marco Maretto
644	The Trullo dwelling type in historical core of Alberobello. Survey on relationship between urban morphology and building typology. Raffaele Tarallo
654	The urban morphology of cities in the future: Évora and Setúbal – Portugal. Maria Céu Simões Tereno, Manuela Justino Tomé, Maria Filomena Mourato Monteiro
666	Architecture and culture in cities with a gender perspective. Complex evaluation from antiquity to the present. Maria Guadalupe Valiñas Varela
678	The city of the dead: an in-vitro city. Rethinking Liège starting from cemeteries. Giovangiuseppe Vannelli, Marc Goossens
692	Drawing as a multidisciplinary tool. A semantic experimentation in Venice. Chiara Vernizzi, Chiara Finizza
702	Three flyovers in the city of Lisbon. Pablo Villalonga Munar

Design a Sustainable Urban Form

712	Piazza dei Cinquecento Alberi. Interweaving Uses and Spaces for Rome's Central Station.
	Luigiemanuele Amabile, Marianna Ascolese, Alberto Calderoni, Vanna Cestarello
722	Patterns of Intention Project hypothesis for San Siro district, Milan. Francesca Belloni, Francesco Bruno
736	A modern and ancient way of making a square. Nicola Campanile
748	Urban regeneration. From the edge of the city walls to the proposal for a square at Porta Maggiore in Rome. Paolo Carlotti

758	The city between nature and artifice. Space and form of Prague river's settlements. Domenico Chizzoniti, Yuliia Batkova
768	Urban morphology and anthropogenic heat flux. Case studies in Barcelona. Helena Coch, Agnese Salvati, Antonio Isalgue
778	Saverio Muratori. Architecture and reality. Francesca Delia De Rosa
786	Salerno in the making: sustainable urban regeneration proposals for the disused railway area of ex scalo merci. Felice De Silva
798	A sustainable and social-orientated re-shaping of the urban building blocks. Annarita Ferrante, Rachele Corticelli, Cecilia Mazzoli
810	Cities and earth's shape Luigi Franciosini
822	Searching for the sustainable "form" of the city. Andrea lacomoni
828	Before and Beyond adaptation. An integral review on local perspectives for morphological transformability. Diego Reinaldo Moya, Diego Andrés Sepúlveda Carmona
840	Designing a sustainable urban landscape. Between urban and rural morphologies. Giulia Annalinda Neglia
852	Urban Form Balance in Landscape's Folds. Rita Occhiuto
864	New centralities in the widespread city Camillo Orfeo
876	Continuing to Write in Small Historic Cores. A Design-Led Strategy for Meda's urban blight. Laura Pezzetti, Helen Khanamiryan, Maria Giulia Atzeni
888	Recovering a lost identity. The ancient river village at the origin of Noventa Padovana. Enrico Pietrogrande, Alessandro Dalla Caneva, Massimo Mucci
896	From Mastercampus to Mastertown: forms of a self-reflective urban community. Carlo Quintelli

906	Formal / informal / syncretic. Towards a different notion of sustainable city. Antonio Vito Riondino
918	Margins in contrast: the former Palomba quarry in Matera. Giuseppe Francesco Rociola
930	Sustainable land reading. Jlenia Ruggiero
944	Shaping the ecological transition: addressing technical strategies from a design point of view. Kevin Santus
952	Prolegomena to a theoretical course in urban morphology based upon the relationships between the shape of the city and the shape of the map. Marco Trisciuoglio
964	Morphology, Morphogenesis, Metamorphosis. The need of a lexicon. Marco Trisciuoglio, Federico Vercellone

Reading U+D Prize

972	Piecemeal Planning. Survey on San Gimignano.
	Marco Marino

- 978 Architecture, urban form and landscape: the work of Bruno Violi in Bogotá.

 Serena Orlandi
- 990 The city of macroisolato. A tool per the urban regeneration project of the medium-size city.

 Giuseppe Verterame

The urban morphology of cities in the future: Évora and Setúbal – Portugal

Maria Tereno¹, Manuela Tomé², Filomena Monteiro³

¹Universidade de Évora, Escola de Artes, Departamento de Arquitetura, Colégio dos Leões

- R. Dr. Emídio Guerreiro 35, Évora, +351963350577, ^{2, 3} Independent Researcher.

E-mail: 1mcst@uevora.pt, 2mjtome@sapo.pt, 3monteiro.m.filomena@gmail.com

Keywords: Urban fabric, evolution, future

Conference theme: Reading the Changing Urban Form

Abstract. The way cities have organized and developed, since their first human settlements, show the marks of the idiosyncrasies of the populations that gave rise to them, whether in the cultural, socio-economic, religious, and functional spheres. A comparative appreciation of the cities of Évora and Setúbal has been done in their evolutions during a period comprehended between the Middle Ages and the present time, while cities contained in walled enclosures, in the Middle Ages, until the present urban expansion. In the name of progress, at the end of the 19th century and the beginning of the 20th century, there was a very significant expansion and transformation of the urban fabric, creating the need to adapt to new circumstances brought about by the automobile, and the historic cities have seen many of their symbolic and identity elements disappear. The disproportionate urban growth and new trends, alerted to new organizational objectives, having returned to the previous model of the historic city with spaces for pedestrian circulation. In the future, it will be even harder to predict a morphological model to follow. Recent events, such as the pandemic, created a new paradigm of work, and if this trend continues, the movement of people will be drastically reduced. In a global society in constant and rapid transformation, with such mutable and unpredictable factors, it is sensible to consider flexible planning strategies regarding urban expansion, but relentless regarding its heritage essence, because unpredictability, everything will be open.

Introduction

Human settlements, as embryos of cities, date back to very distant times. The way in which they were organized and developed diachronically, show the marks of the peculiarities of the populations that gave rise to them, whether in the cultural, socio-economic, religious, and functional spheres. Évora and Setúbal are cities with very distant origins, still preserving their historic centre, delimited by a set of walls whose construction dates to the Middle Ages. These walls are remarkable for the interpretation of the urban picture and can be seen in the design of the urban fabric, in the case of Évora, as a radio-concentric city, and in the case of Setúbal, as an elongated shape, generated by the orientation of urban axes parallel to the coastline. Taking these cities as a case study, in a time span that covers from the Middle Ages until now, we compare their evolution as walled cities, as well as their expansion beyond the city walls. To make this comparison, relevant bibliographical documents, cartography, iconography and photographic images of both cities were used. These elements were gathered and then analysed considering the era where they were produced.

Another factor, not least is the support of the decades of academic and work experience of the authors, as well as the profound knowledge that the authors have about both cities, either from their past times, and currently.

1. Evolution of the urban morphology in Évora and Setúbal

The medieval defensive system was reinforced since 1640, with the construction of modern bastioned fortifications that enclosed the consolidated urban areas.

With the creation of these new limits, there was a disruption of the old urban setup, with the loss of functionality of the old defensive structure and its opening to widen the walled city, creating better accesses and new neighbourhoods.

In the end of the 19th century and the beginning of the 20th century new paradigms of development and wholesomeness emerged giving rise to the creation of new principles of urban morphology.

1.1. The Modern Age

The restoration of national independence in 1640 and the political situation that the country was experiencing at that time, led to a higher concern with the protection of the villages, leading to the improvement of the defensive systems, either by reinforcement of existing structures or by building new ones, after 1640.

Several military engineers were dedicated to the construction of the new fortifications. In Évora, military engineers Charles Lassart, Jean Gillot and Nicolau de Langres worked here in the construction of the new fortifications. We consider Engineer Jean Gillot and Fr. Johannes Cosmander, who conceived the new defense structure, João Ruiz Mouro, and João Thomas Correa. Jean Gillot represented the studies with drawings of the outskirts of the village with great definition of details. As in Évora, Nicolau de Langres also worked in Setúbal, having made blueprints of this fortification, although with a more simplified layout.

In Évora, the initial urban center focused the urban evolution in a walled enclosure and determined the radial organization of the various types of urban design, with the roads radiating from the main doors (Figure 1).

In Setúbal, the centralization of the urban center and the coastline determined the urban organization, with the development of the main roads parallel to the course of the Sado River (Figure 1).

The religious power, and influence of churches in the development and in the urban morphology,

dates to the Christian Reconquest, in the 12th century. In Setúbal it was based in the churches of Santa Maria da Graça and São Julião, which became the first two parishes until the 16th century when the parishes of São Sebastião and Nossa Senhora da Anunciada were created, in 1553.

These four parish churches are mentioned in the voyage of Cosme de Medici and designed by Pier Maria Baldi (Figure 2), in the urban profile as landmarks of the city, which have remained until the present, with the exception of the Church of S. Sebastião which was demolished in the 19th century. However, the current Church of São Sebastião, in the Convent of São Domingos, is also a relevant mark in the city's image.

1.2. The present

With the introduction of the canning industry in the 19th century, Setúbal enjoyed a big economic development and started a process of big urban transformations that would happen during the following century.

In the name of progress, at the end of the 19th century and the beginning of the 20th, there was a very expressive expansion and transformation of the urban fabric, creating the need to adapt to the new circumstances brought by the car, and the new social aspirations and their insertion in the city.

In the name of progress, at the end of the 19th century and the beginning of the 20th, there was a very expressive expansion and transformation of the urban fabric, creating the need to adapt to the new circumstances brought by the vehicle, and the new social aspirations and their insertion in the city. The historic cities saw the disappearance of many of their symbolic and identity elements.

Until the middle of the 20th century the cities remained confined to the walled space, having then emerged new urban dynamics influenced by European movements. With the changes recommended for the cities, an environmental quality would result that surpassed the limits of the "historic medieval city". A new cycle of economy based on industry was also beginning. The adaptation of cities to new realities began with the implementation of public facilities, infrastructure, public walks, creation of new public spaces and the organization and regulation of buildings.

The development of these cities can be understood through the photographic images that constitute fundamental testimonies for their knowledge from the mid-19th century onwards. Of Setúbal stands out the first known photograph, which contributes to the understanding of its urban and architectural history, by Anthero Seabra. For Évora we must refer José Pedro Passaporte.

Portugal was going through a period of new policies, called "Estado Novo", during which new interventions in the historic urban fabrics were planned. In Évora, Étienne de Gröer designed the creation of new squares, opening different streets and realigning others, through the demolition of existing buildings. In Setúbal, João Aguiar designed the General Urbanization Plan. Of this Plan, the devaluation of monuments (fortifications) and the existing urban structure stands out, with demolitions that advocated a great expansion, zoned on a structure of main roads that traversed the city, ripping perpendicularly through the existing main streets. New ways were pointed towards the already created Av. Luísa Todi, whose relevance was reinforced with the construction of landmark buildings, to the detriment of the old town facing Sado, with the current Av. Dr. António Rodrigues Manito becoming a major road axis.

In Évora, the urban space defined by the successive urbanization plans was structured through the construction of a set of roads, some radial and others circular, which allowed the

interconnection of the various neighbourhoods scattered around the historic centre surroundings. The constitution of circulation axes, inside the walled space, together with the constructive reinforcement along the paths, would create, according to Gröer, a more intense urban image adapted to the demands of the new times.

The preliminary urbanization plan for Évora, designed by the urbanist architect Étiènne de Gröer, began in 1942, proposing different types of interventions for different socio-urban scenarios. Outside of the entire walled space, Gröer proposed the construction of a new urban area with the characteristics of a "garden city" that, surrounding the old nucleus, constituted a "lung" that would allow for a better environmental quality.

In Setúbal, wide avenues were created featuring new typologies, with two lanes separated by a tree-lined central space, and drawn perpendicularly and parallel to Av. Luísa Todi, projecting the city to the North and East with the construction of new districts. This transversal profile of the streets has been changing and there is currently only Av. 22 de Dezembro.

The current Évora Urbanization Plan, maintaining much of the road structure proposed by Gröer in 1944, continues to preserve the spirit of a radial city with the respective circulars, densifying the housing areas, which fill the previously existing urban voids.

The urban consolidation of Setúbal remained within the limits of the 17th century fortification until the end of the 19th century, when the earthworks carried out on the Sado River allowed the acquisition of new areas for construction and the transformation of Rua da Praia and the beach into the new avenue, changing the urban morphology, making this avenue the main structuring axis of the city.

The city expanded to the South (Sado River), with the creation of equipment and large lots for housing, to the North and East, with the creation of housing districts, with great emphasis on social housing.

The morphological structuring lines of these medieval cities have changed with the new roads, but they have kept their urban center, which dominates all the morphological space (Figure 3).

2. Causes of urban morphology transformation, different morphological treatment scenarios.

Cities have undergone morphological changes over time for very different reasons, with Évora being an example of destruction by the same culture, during the Islamic period.

The factors of progress, such as industrialization, also completely altered the image and morphology of cities, with the excessive influx of populations to cities, creating factories and housing and travel needs. The rampant growth of cities and their ever-increasing size has made the use of the motor vehicle essential. This factor that has contributed in a very relevant way to the alteration of the urban morphology configuration, as well as to the loss of heritage values of reference, to allow the automobile circulation.

The current pandemic (COVID-19) has changed the paradigm of the ways of working, demonstrating that work can be done from the home, may also have consequences for the use of means of transportation and the use of urban spaces.

Another factor that contributes to changes in people's lives are armed conflicts, determinant in the maintenance or alteration of references in correlation with the morphology of cities and the consequent emergence of new morphological dynamics.

We try to give some examples of the situations mentioned above.

2.1. Automobile occupation

In the old walled enclosures, due to the growing need for automobile traffic, several old gates

(19th and 20th centuries) were demolished, as well as other relevant sections of the walls. In Setúbal, several adaptations were made, with reference being made to the total connection between Praça do Sapal and the surrounding urban areas, with the demolition of Porta Nova for a better connection to Bairro do Troino, and other doors and sections of the medieval wall to the opening of the same. The urban centre, with all its valences, has also become the center of the city's road network. The new urban models determined the expansion of the urban space with the Sado River landfill to create large lots of housing, equipment, and industry.

At the end of the 20th century, we witnessed the proliferation of a new design of renewal in the road network, to solve the flow of traffic at intersections, by building traffic circles, which invaded our cities.

This new system of intersecting roads reached a diffusion that sometimes exceeded the rationality of environmental and cultural management, causing in Setúbal the destruction of sections of the aqueduct, whose construction dates to 1487 and earned the classification of Public Interest Property in 1971 (Figure 4).

2.2. Economic and industrial development. The transformation of the landscape

The historic center of Évora has a fully consolidated urban structure, and the buildings are progressively being restored by their owners. Following the classification of the historic center by UNESCO, in 1986, tourism has played an important role in the city's experience.

The urban design has been maintained, but the dynamics of morphology has changed with the changes of use of the building for tourism.

Setúbal had a strong connection to the river, either by the factor of economic sustainability or by the length of beach along the coast, which combined with the natural environment, the favourable climate, and the quality of its waters, made it a beach holiday destination, to which the city has adapted with the construction of support equipment necessary for this use.

Industrial development dictated a more profitable urban occupation of the beach area with the need to build canneries there.

The city expanded along the river to create new blocks of construction dedicated to the canning industry, which also no longer exist. (Figure 5).

3. Motivation for the morphological changes. Other paradigms

The causes of destruction and reconstruction can be quite varied, from natural catastrophes which can submerge cities and make ancestral cultures disappear, as is the case of Alexandria, to earthquakes, or volcanic eruptions, among others as in the example of Palmira, whose existence benefited from the presence of an oasis in the desert

Through the studied cities we verified the alteration of their urban morphologies, throughout several centuries, for several reasons that refer to new forms of technological, hygienic and health, economic, sociological, and political life.

However, nowadays these dynamics arise at a faster pace and, for the most part, unexpectedly, of which we give some examples, and for which a satisfactory solution has not always been found for the respective communities.

3.1. Technical development

The construction of the Alqueva Dam (1975/2010) on the Guadiana River in Portugal, allowed a major agro-industrial development in the surrounding area and a major transformation of the landscape.

For this construction it was necessary to relocate (1998 / 2002) the old village Aldeia da Luz,



which would be completely submerged in the largest artificial lake in Europe.

A new village was built in the image of the previous one, without, however, having reached the goal of total acceptance by the population, who live with the memory of the previous village.

3.2. Natural disasters

Setúbal has a location that makes it vulnerable to accidents caused by nature and its destruction. With the prospect of rising sea waters, it will be one of the cities with the lowest part at risk, and the Sado River may come to reclaim what was taken away from it. It has already suffered several earthquakes that almost destroyed it, namely in 1531, 1755 and 1858. The streets were destroyed, the buildings were damaged from the second floor onwards and there was a great loss of historical heritage. This destruction forced repair work to be carried out over a number of years. However, the urban morphology of the city was maintained with the reconstruction on the foundations of the existing buildings.

The same did not happen in Lisbon, that when the destruction occurred with the 1755 tsunami, the managers appointed by King D. José I, for this purpose, opted to make tabula rasa, of the territory, ignoring all the existences, including the cadastral ones, they planned a new urban area with a new morphology in which only the main references were maintained, namely the churches, with the Church of Carmo still in ruins that are still preserved. It continued to be the city's urban center.

3.3. Pandemics (COVID-19)

The COVID-19 pandemic, with the restrictions imposed for public health reasons, has given cities an image never seen before: completely deserted cities. There has been no morphological change, only the image and experience of city life has changed.

This situation brought about new habits that, in many cases, will remain and reveal to us the existence of cities that are less lived out, where the use of the car for daily commuting is more reduced and the streets, once again, are less crowded.

3.4. Destruction by armed conflict

The current geopolitical situation in Ukraine demonstrates that urban morphologies and consolidated cities can be destroyed in seconds by the power of current military weaponry, leaving the question of which way to go when the situation ends.

- Rebuild in a manner similar to previous presences? It will mean devising a false history.
- To build by tabula rasa of the existing? It will mean erasing the morphological and cognitive references.
- Maintaining the morphology of cities with the reconstruction of the buildings that are part of the cognitive memory of the citizens and that constitute the material and immobile heritage that embodies the immaterial heritage? It will mean an approach to the sociological balance of the community.

4. The appeal to cognitive memory after the destruction of heritage references

The feeling of loss of identity, which can cause the disintegration of citizens or the sociological instability associated with nostalgia, makes us feel the desire to relive the past, revisiting images from those times or recreating artificial scenarios, when the renovations carried out have caused irreversible changes. Sometimes the nostalgia of the communities demands the recreation of this destroyed heritage, arising the need to revive the memories with the

construction of replicas, museums, photographic and other exhibitions.

In the case of Setúbal, in 2005, a replica was built of one of the oldest wells in Setúbal, the Poço do Concelho, which was demolished in the mid-20th century, when it was no longer used by the population. Also, the recent urban rehabilitation carried out in the riverside area restored the Praia da Saúde in this space, eliminating the old boat construction site that existed there. Museums are a relevant example of heritage loss showcases, in all cities. Part of this heritage is still present, but decontextualized. Furthermore, we refer to the example of the Museu Nacional Frei Manuel do Cenáculo in Evora, which contains a collection of architectural elements taken from buildings of various urban periods of the city.

5. What scenarios for the future of the cities?

The disproportionate urban growth and new trends, alerted to new organizational objectives, have returned to the previous model of the historic city, in which pedestrian circulation spaces are privileged.

Considering recent factors such as the pandemic, which has created a new paradigm for work, it will be more difficult to predict a morphological model to follow in the future. If this trend continues, the movement of people in cities will be drastically reduced.

In the face of climate change, it would be desirable that they influence behavioral practices, more appropriate to the permanence of the urban space and the persistence of the cognitive memory of the population of the historic city, in which pedestrian circulation spaces are privileged, in a less polluted city.

All these factors, whose future is unknown, may appear to us in an unknown way and in a very quick time, influencing the ways in which cities and their respective morphologies will develop, as well as the decisions to be taken.

Conclusion

In a global society in constant and rapid transformation, with such mutable and unpredictable factors, it is sensible to think of flexible planning strategies regarding urban expansion, but implacable regarding its heritage essence, because in the unpredictability, everything will be open, except the feeling of life and collective memory of communities.

It would be desirable that there be no changes in the historic urban morphologies, for these remain very incisive in the identity of the communities. Likewise, special care should be taken with the destruction of the architectural heritage of cities, as they constitute fundamental references of collective memory.

Whatever the future and the results in the territory, it will be correct to plan the territory to be occupied, using multidisciplinary work teams, and always with the perspective that changes may occur outside any planning, and in these cases, it will be necessary to restart the process in view of the new premises (Figure 6).

The idea of ideal planning is not recent, and already in the 16th century, the genius Leonardo da Vinci projected the ideal city as an organism structured as a whole, however this organism has its own life and external influences always in constant mutation and an image that is always unfinished, because today is no longer tomorrow. "We understand that the intervention actions in this[these] old city[ies], should follow judicious solutions, in the understanding that its working stage is a city that has consolidated social and memory values, which should be associated with the new working objectives, increasing its potential and improvement of practical results of the actions." (Tomé, 2017).

We can only hope that, in the future, the gods will enlighten the minds of the designers and

managers of the territory in the most appropriate decisions for the daily and future life of communities, always keeping in mind that there is a heritage that, under any circumstances, as a collective good should be maintained (Figure 6).

Our objective should be the continuity of a society sustained by forces of physical-functional, organizational-intellectual, and practical-emotional balance, for a desirable sociological balance.

References

- Magalotti, L., & Baldi, P. M. (1933). Satubal. Em L. Magalotti, A. S. Rivero, & A. Rivero (Edits.), Viaje de Cosme de Médicis por España y Portugal (1668-1669) (Manuscrito (1668-1669), BNCF, BML ed., pp. 118-123). Madrid: Sucesores de Rivadeneyra.
- Monteiro, M. F. (2011). Sistema Monástico-Conventual e Desenvolvimento Urbano da Évora na Baixa Idade Média (Tese de Doutoramento, Documento Policopiado ed.). Évora: Universidade de Évora.
- Tomé, M. M. (2017). SETÚBAL: Topologia e Tipologia Arquitectónica (séc. XIV XIX). Memória e futuro da imagem urbana. Caleidoscópio Edição e Artes Gráficas, SA.

Illustrations and tables

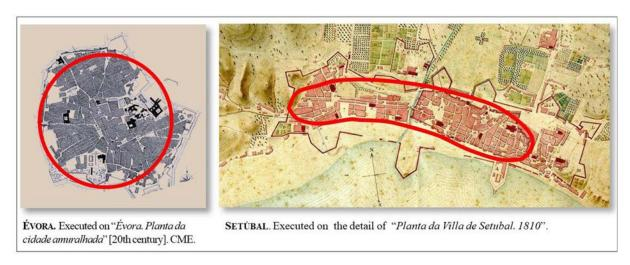


Figure 1. Évora and Setúbal: Urban morphology scheme of these cities.

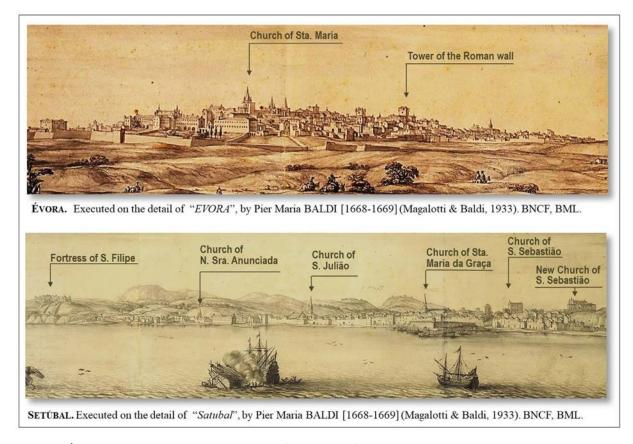


Figure 2. Évora and Setúbal: View of the cities (17th century).

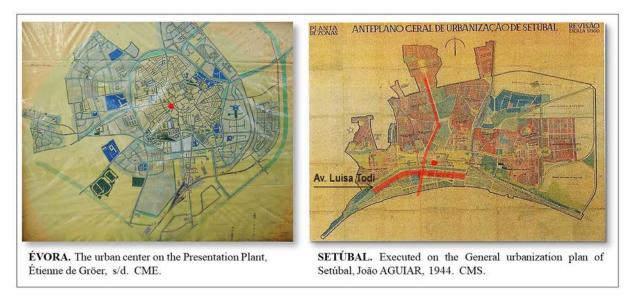


Figure 3. Évora and Setúbal: Urbanization Plans (20th century).



Figure 4. Évora and Setúbal: Examples of cultural heritage demolitions due to cities' adaptations to car traffic.

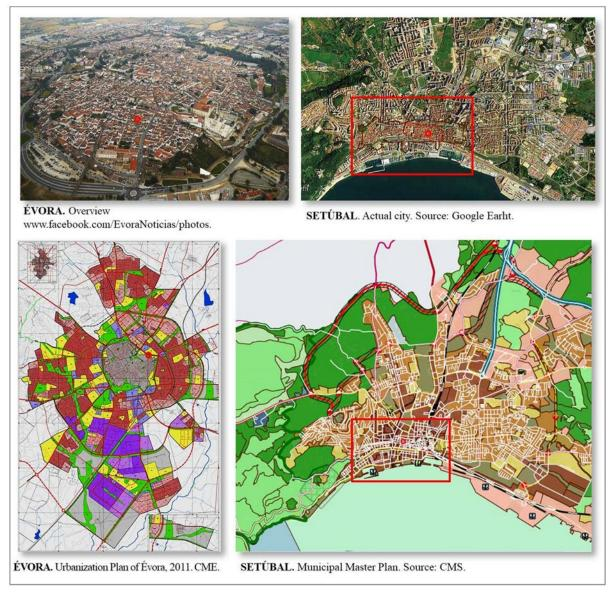


Figure 5. Évora and Setúbal: Nowadays.



Figure 6. What will the future be?